



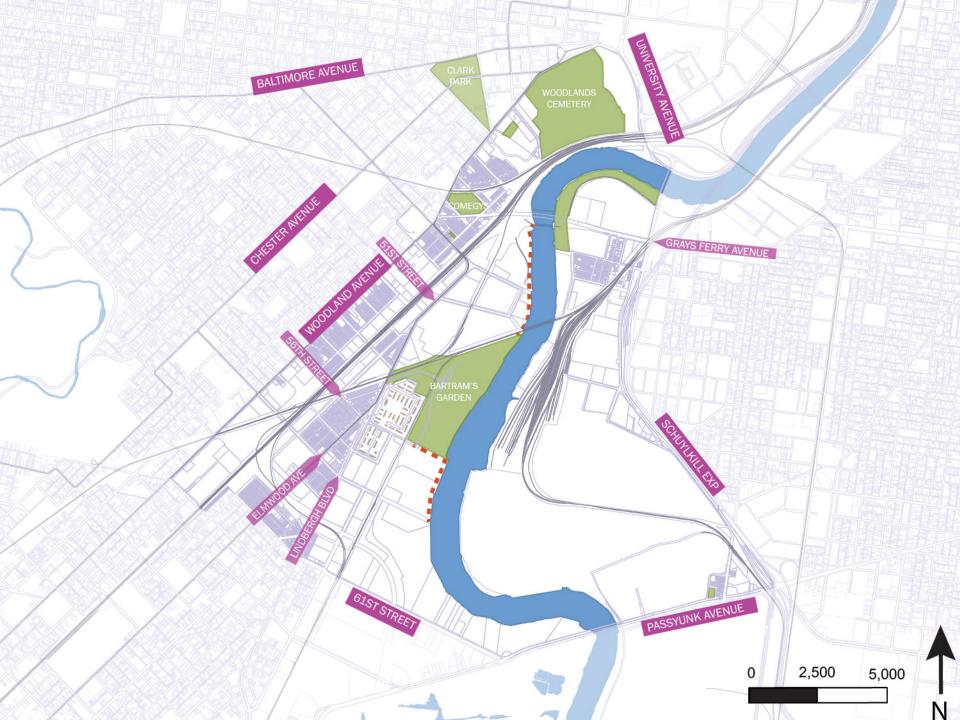


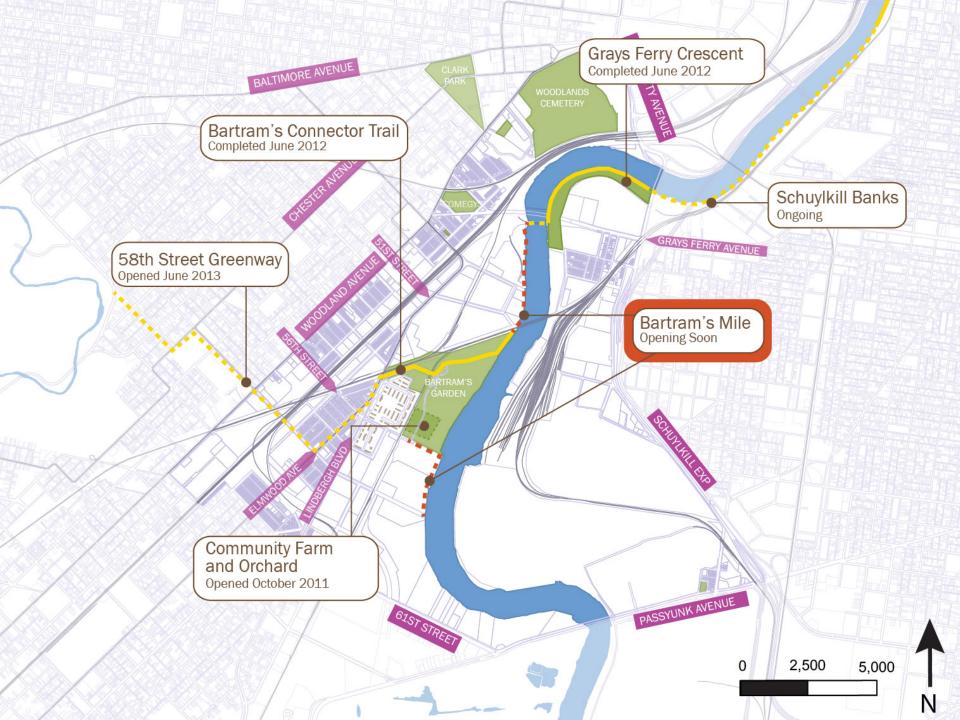




goals















- Fall 2012: analysis and public outreach
- Winter/Spring 2013: design concepts
- Summer 2013: civic feedback
- Fall 2013: finalize design
- Winter 2014: permits and approvals
- Summer 2014: Phase I construction
- Summer 2015: Phase I ribbon cutting

target schedule

Direct interaction with the river

Innovative programming
New ways to experience nature
Playground for adults

Preserve tranquility

Development orientation

Why stop at 100 feet

Nexus of industry and botany
Connections as important as riverfront

Non-traditional play equipment Kite flying







program ideas: kids








program ideas: adults

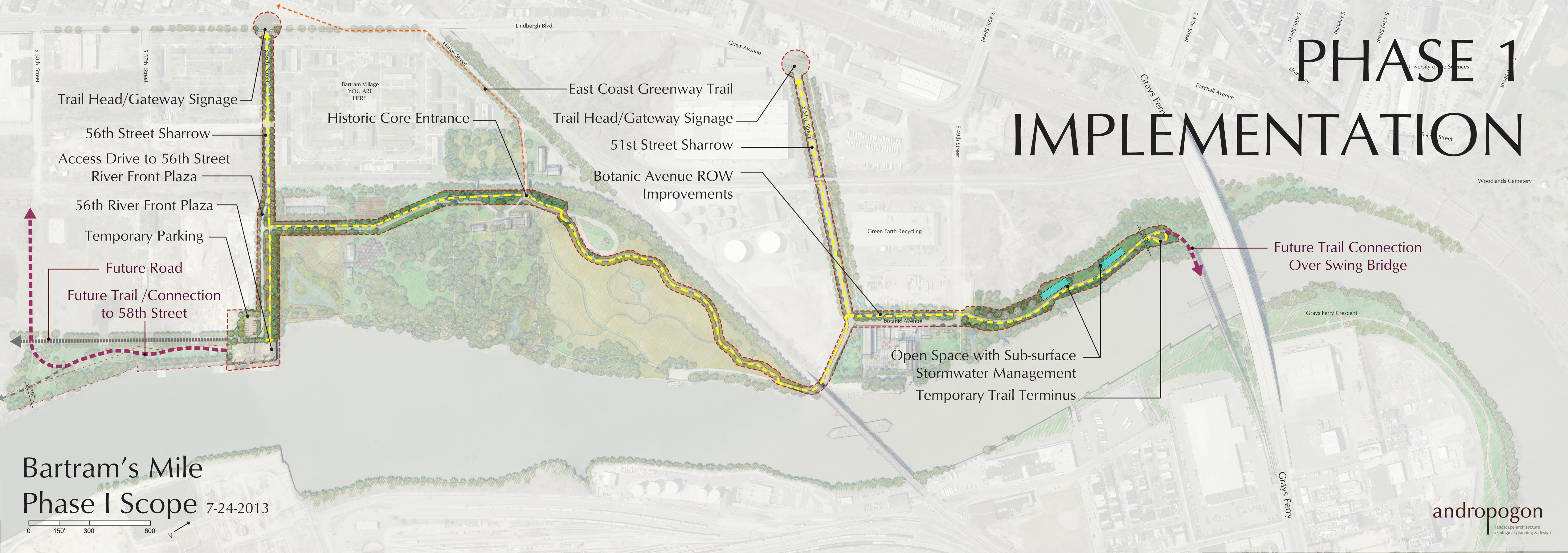


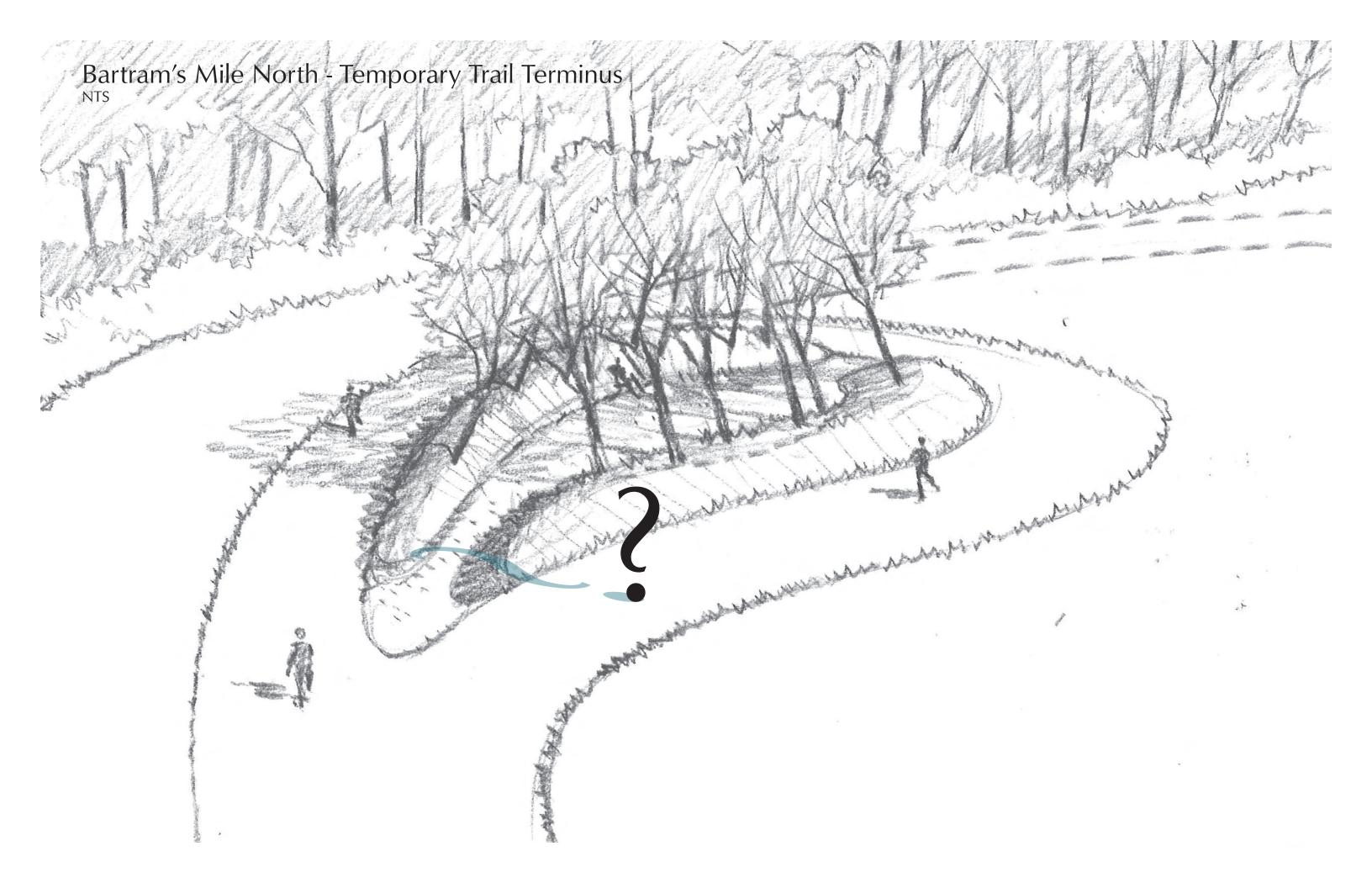




program ideas: nature





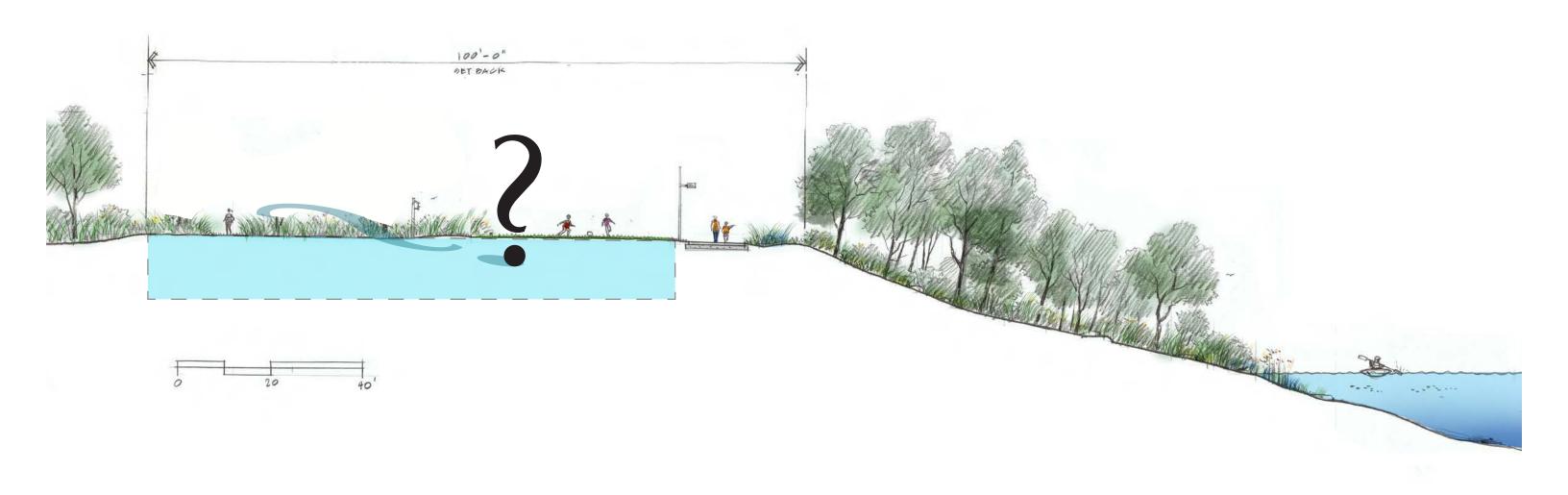


Bartram's Mile North - Temporary Trail Terminus - Precedent



Bartram's Mile Phase I Implementation 7-24-2013

Bartram's Mile North - Open Space Area w/ Sub-surface Stormwater Management



Open Space Precedents



Bartram's Mile Phase I Implementation 7-24-2013


Bartram's Mile North - Botanic Avenue Improvements 1/8"=1'-0"



Bartram's Mile 51st and 56th Street Sharrows



Bartram's Mile - Trail Head/Gateway Signage Precedents

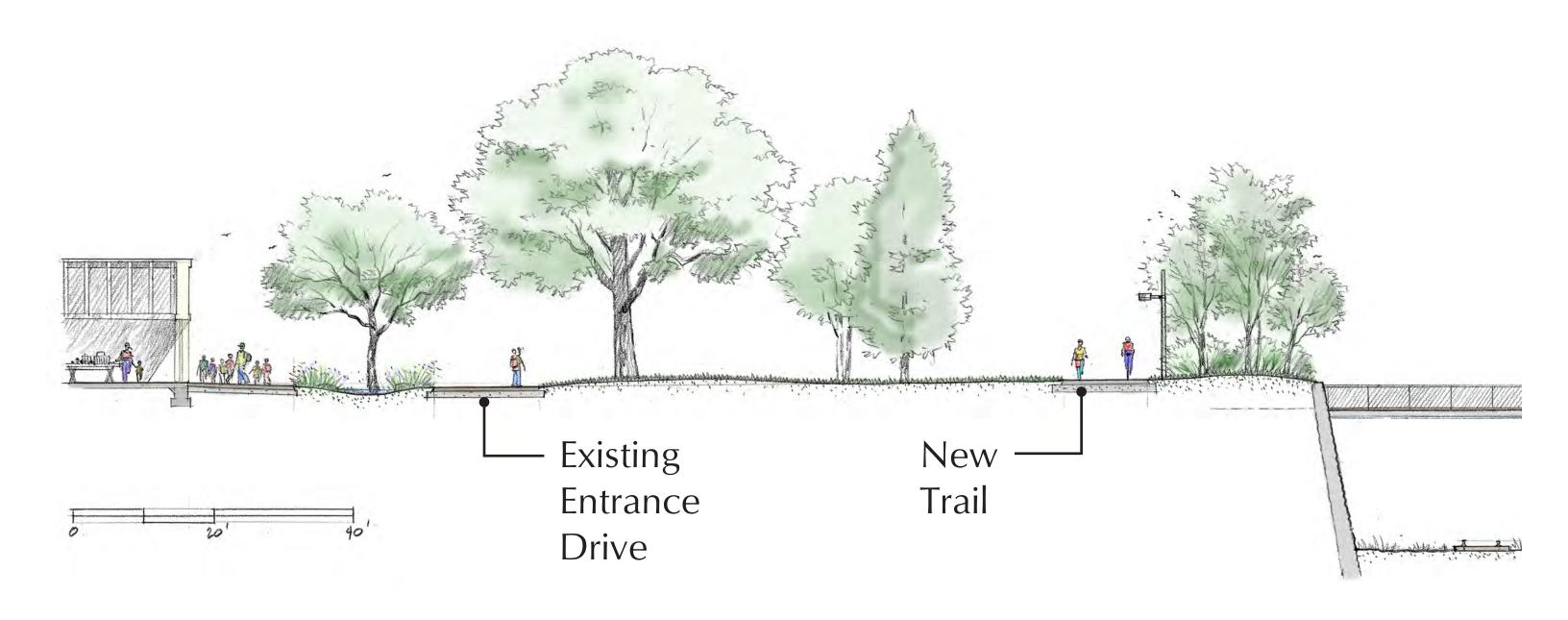





Bartram's Mile - Connection to East Coast Greenway Trail




Bartram's Mile Historic Core - Entrance






Bartram's Mile South - Riverfront Plaza Precedents LUX - Alleswirdgut - 2004



Bartram's Mile Phase I Implementation 7-24-2013

Prince Arthurs Landing



Bartram's Mile Phase I Implementation 7-24-2013

Pirrama Park - Austraila




Pirrama Park - Austraila




Bartram's Mile South - Riverfront Plaza Precedents Ballast Point Park



Riverfront Commerative Park





- What excites you about this vision?
- What concerns you?
- What should the "open spaces" look like?
- How can we make the "community gateways" more creative?
- What sort of activities would make you want to visit Bartram's Mile in the future?

tonight's questions

- Incorporate public comments
- Finalize design
- Begin approvals for Phase I trail construction
- Fundraising from public and private sources
- GOAL: Ground breaking in 2014

next steps

 Submit any more thoughts you have at <u>praxis@design.upenn.edu</u>, or call us at 215-746-3849.

 Monitor the project at <u>www.planphilly.com/bartramsmile</u>.

 Thank you to Whispering Leaves (4615 Woodland Avenue) for the delicious food!

thank you!